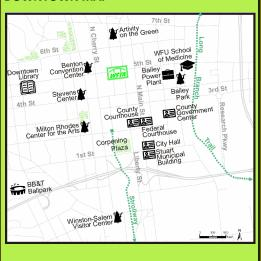
## MORE EVENING, SATURDAY, & SUNDAY SERVICE ADDED TO EXISTING ROUTES

On January 2, 2018 WSTA began running additional Evening, Saturday, and/or Sunday service to some of its fixed routes. To learn if your route has added service please review the following chart.

Route	Added Night Service	Added Saturday Service	Added Sunday Service	
80	Х	Х	Х	
86	Х	Х	Х	
90	Х	Х	Х	
91	Х	Х		
92	Х	Х		
94	х		Х	
101			х	
104	Х	Х	Х	
106	х	х	х	
107			Х	
108	Х	Х	Х	

#### **DOWNTOWN MAP**



# WSTA FIXED ROUTE BUS FARES (Exact fare only)

#### **Adults Fares**

Cash - \$1.00

Transfers - Free

30-Day Pass - \$30.00

10-Ride Pass - \$10.00

### **Elderly-Disabled & Medicare Card Holders**

Cash - \$.50

Transfers - Free

30-Day Pass - \$15.00

10-Ride Pass - \$5.00

<u>Children</u> shorter than the farebox and accompanied by an adult ride **free**.

Senior Citizen or Medicare Card or WSTA Special Population Card required as ID for Elderly and Disabled passengers.

#### **HOLIDAY SERVICE**

WSTA is CLOSED on the following holidays:

New Year's Day

Birthday of Martin Luther King, Jr.

**Good Friday** 

Memorial Day

Independence Day

**Labor Day** 

Thanksgiving Day

**Christmas Day** 

#### WSTA SERVICE HOURS

(vary by route)

Monday - Friday: 5:00 AM to 11:30 PM

Saturday: 6:00 AM to 11:30 PM Sunday: 7:00 AM to 6:30 PM

#### WANT TO REDUCE YOUR WAIT TIME?

Use NextBus! WSTA's real-time travel software program allows you to plan and track your trip on your mobile device, laptop or computer.

You can design your trip by signing up for text message alerts, which will alert you when your bus is headed to your stop. Want to know more about how to use NextBus?

#### Contact us at:

Phone: 336-727-2000 Website: www.wstransit.com

#### WSTA BUS STOPS HAVE CHANGED!

The WSTA bus stops are now green with more information available. It includes all routes you can catch at the bus stop, the bus stop number, as well as customer service contact information. Also, you can use the bus stop numbers on Nextbus. By plugging in the bus stop number, Nextbus can inform you of the arrival of the next bus.




All WSTA buses are equipped with wheelchair lifts and front loading bicycle







Hanes Mall



**Knollwood St & Patricia Ln** 

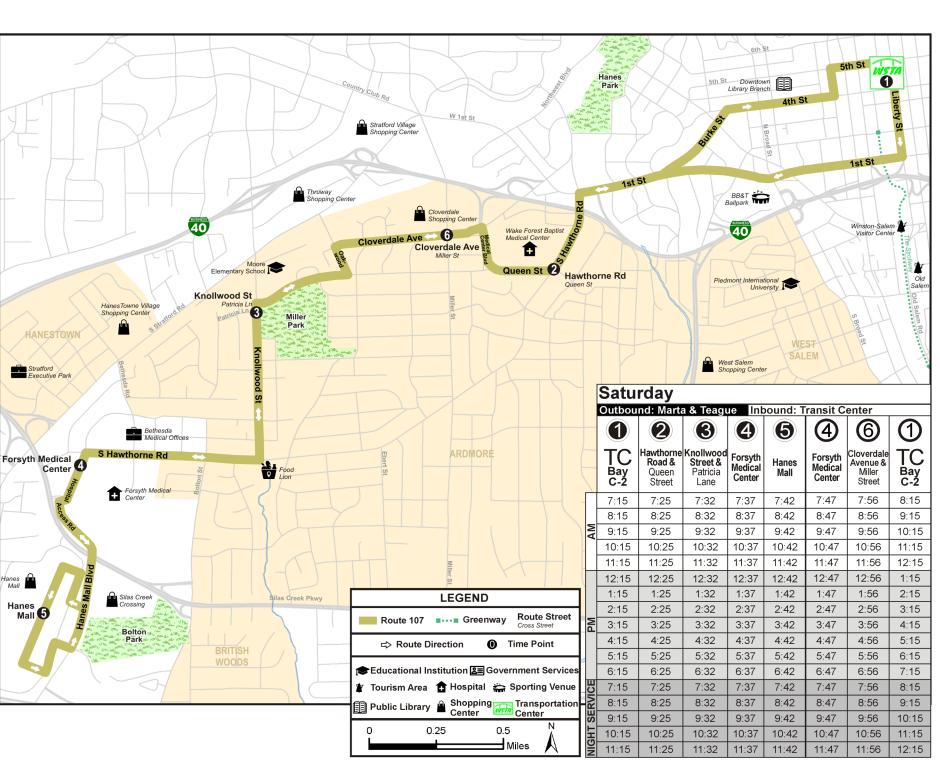
**Hawthorne Rd & Queen St** 

Clark Campbell
Transportation Center Bay C-2

"WHEREVER LIFE TAKES YOU"



For more information call 336-727-2000 TTY NC Relay 1-800-735-8262



#### Monday - Friday Outbound: Marta & Teague Inbound: Transit Center 6 6 awthorne Knollwood loverdale Forsyth Forsyth Road & Street & Hanes Avenue & Medical Medical Bay C-2 Bay C-2 Patricia Miller Queen Mall Center Center Street Street Lane 6:47 6:56 7:15 6:15 6:25 6:32 6:37 6:42 7:47 7:56 8:15 7:15 7:25 7:32 7:37 7:42 8:25 8:37 8:42 8:47 8:56 9:15 8:15 8:32 9:15 9:32 10:15 9:25 9:37 9:42 9:47 9:56 10:15 10:25 10:32 10:37 10:42 10:47 10:56 11:15 11:15 11:25 11:32 11:37 11:42 11:47 11:56 12:15 12:15 12:25 12:32 12:37 12:42 12:47 12:56 1:15 1:15 1:25 1:32 1:37 1:42 1:47 1:56 2:15 2:15 2:25 2:32 2:37 2:42 2:47 2:56 3:15 3:37 3:42 3:15 3:25 3:32 3:47 3:56 4:15 4:15 4:25 4:32 4:37 4:42 4:47 4:56 5:15 5:15 5:25 5:32 5:37 5:42 5:47 5:56 6:15 6:15 6:25 6:32 6:37 6:42 6:47 6:56 7:15 7:15 7:25 7:32 7:37 7:42 7:47 7:56 8:15 8:15 8:25 8:32 8:37 8:42 8:47 8:56 9:15 9:15 9:25 9:32 9:37 9:42 9:47 9:56 10:15

	Sunday									
	Outbound: Marta & Teague Inbound: Transit Center									
		2	3	4	<b>(5)</b>	4	6	1		
	TC Bay C-2	Hawthorne Road & Queen Street	Knollwood Street & Patricia Lane	Forsyth Medical Center	Hanes Mall	Forsyth Medical Center	Cloverdale Avenue & Miller Street	TC Bay C-2		
AM					7:42	7:47	7:56	8:15		
	8:15	8:25	8:32	8:37	8:42	8:47	8:56	9:15		
	9:15	9:25	9:32	9:37	9:42	9:47	9:56	10:15		
	10:15	10:25	10:32	10:37	10:42	10:47	10:56	11:15		
	11:15	11:25	11:32	11:37	11:42	11:47	11:56	12:15		
PM	12:15	12:25	12:32	12:37	12:42	12:47	12:56	1:15		
	1:15	1:25	1:32	1:37	1:42	1:47	1:56	2:15		
	2:15	2:25	2:32	2:37	2:42	2:47	2:56	3:15		
	3:15	3:25	3:32	3:37	3:42	3:47	3:56	4:15		
	4:15	4:25	4:32	4:37	4:42	4:47	4:56	5:15		
	5:15	5:25	5:32	5:37	5:42	5:47	5:56	6:15		
	6:15	6:25	6:32	6:37	6:42	6:47	6:56	7:15		



10:15

11:15

10:25

11:25

10:32

11:32

10:37

11:37

10:42

11:42

10:47

11:47

10:56

11:56

11:15

12:15

This map is provided as a public information resources and every reasonable effort has been made to assure the quality of the map. This data information and related graphics are not legal documents and are not intended to be used as such. The City of Winston-Salem and WSTA makes no warranty, express or implied, as to that accuracy, reliability, utility or completeness of this information. The City of Winston-Salem and WSTA assumes no liability either for any errors, omissions, or inaccuracies in the information provided regardless of the cause of such or for any decision made, action take, or action not taken by the user in reliance upon any maps or information provided replaced herein.